NSW Arbovirus Surveillance and Mosquito Monitoring 2022-2023

Weekly Update: Week ending 22 April 2023 (Report Number 27)











Summary

Arbovirus Detections

- Sentinel Chickens: Kunjin virus antibodies were detected in a blood sample collected at West Wyalong from chickens that previously tested negative indicating recent exposure to this virus. There were no new detections of Murray Valley encephalitis virus antibodies in blood samples collected elsewhere in inland sites.
- Mosquito Isolates: There were no detections of Ross River, Barmah Forest, Murray Valley encephalitis, Kunjin or Japanese encephalitis viruses in mosquitoes.

Mosquito Abundance

- Inland: LOW at Albury, Balranald, Bourke, Cootamundra, Corowa, Deniliquin, Forbes, Goulburn, Griffith, Grong Grong, Leeton, Macquarie Marshes, Mathoura, Moama, Moree, Murrumbidgee, Narrandera, Temora, Wagga Wagga, Walgett and Yass.
- Coast: LOW at Kempsey, Mullumbimby, Nambucca, Wauchope and Wyong. MEDIUM at Bega, Port Macquarie and Tweed Heads. HIGH at Byron Bay, Gosford, Lake Cathie and Newcastle. VERY HIGH at Ballina.
- Sydney: LOW at Blacktown, Camden, Canada Bay, Earlwood, Hawkesbury, Hills Shire, Northern Beaches, Penrith and Sydney Olympic Park. MEDIUM at Bankstown and Liverpool. VERY HIGH at Parramatta.

Environmental Conditions

- Climate: In the week ending 22 April 2023, there was low rainfall across most of NSW with moderate rainfall near Sydney, along parts of the mid north coast, and near the Queensland and Victorian borders. There is likely to be below average rainfall across most of NSW in May. In May, minimum temperatures are likely to be below average in northern inland areas and about average elsewhere. Maximum temperatures are likely to be above average across most of the state and about average along the coast and Victorian border.
- Tides: High tides over 1.8 metres are predicted for 5-9 May, which could trigger hatching of Aedes vigilax.

Human Arboviral Disease Notifications

Ross River Virus: 7 cases were notified in the week ending 8 April 2023.

• Barmah Forest Virus: 1 case was notified in the week ending 8 April 2023.

Comments and other findings of note

Mosquito numbers have declined as temperatures have decreased, especially in inland areas where overnight minimum temperatures have been low. Mosquito trapping and sentinel chicken surveillance has ceased for this season in the inland areas as of 22 April 2023 (Southern, Murrumbidgee, Western and Far West regions of NSW).

Weekly reports are available at:

www.health.nsw.gov.au/Infectious/mosquito-borne/Pages/surveillance.aspx

Please send questions or comments about this report to:

Surveillance and Risk Unit, Environmental Health Branch, Health Protection NSW: hssq-ehbsurveillance@health.nsw.gov.au

Testing and scientific services are provided by the Department of Medical Entomology, NSW Health Pathology, Institute of Clinical Pathology and Medical Research (ICPMR) for mosquito surveillance, and the Arbovirus Emerging Diseases Unit, NSW Health Pathology (ICPMR) for sentinel chicken surveillance.

The arbovirus surveillance and mosquito monitoring results in this report remain the property of the NSW Ministry of Health and may not be used or disseminated to unauthorised persons or organisations without permission.

Cover photos:

SPHN (EH) 220867

Arbovirus Detections

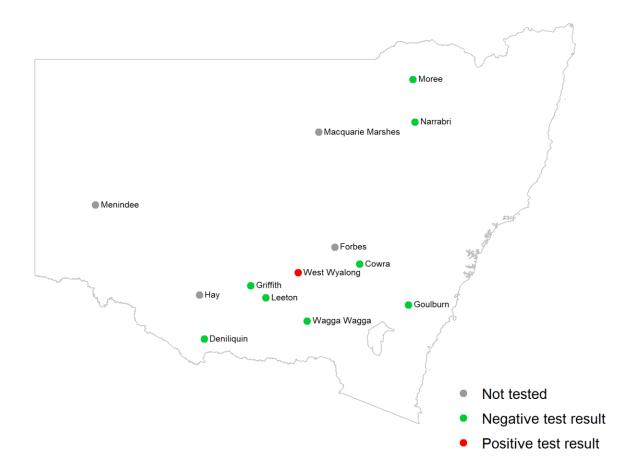
This section details detections of Murray Valley encephalitis virus, Kunjin virus, Ross River virus, Barmah Forest virus and Japanese encephalitis virus in the NSW Arbovirus Surveillance and Mosquito Monitoring Program.

Sentinel chickens

Chickens are bled for detection of antibodies directed against Murray Valley encephalitis virus, Kunjin virus and Japanese encephalitis virus, indicating exposure to these viruses. Test results for the past three weeks are shown in the map below and all positive test results for the season are detailed in the table. A positive test result indicates one or more chickens in a flock tested positive for the <u>first time</u> to antibodies directed against a particular virus, indicating newly acquired infection.

Sentinel chicken antibody test results for samples collected in the two weeks to 22 April 2023

There was a positive test result for Kunjin virus for a sample collected at West Wyalong. There were no new positive test results for Murray Valley encephalitis virus in samples collected elsewhere in inland sites.



Positive test results in the 2022-2023 surveillance season

Date of sample collection	Location	Virus
12 January 2023	Menindee	Murray Valley encephalitis
12 January 2023	Menindee	Kunjin
19 January 2023	Menindee	Murray Valley encephalitis
20 January 2023	Macquarie Marshes	Murray Valley encephalitis
26 January 2023	Menindee	Murray Valley encephalitis
29 January 2023	Leeton	Murray Valley encephalitis
5 February 2023	Menindee	Murray Valley encephalitis
5 February 2023	Menindee	Kunjin
6 February 2023	Deniliquin	Murray Valley encephalitis
6 February 2023	Forbes	Murray Valley encephalitis
6 February 2023	Hay	Murray Valley encephalitis
6 February 2023	Macquarie Marshes*	Murray Valley encephalitis
12 February 2023	Deniliquin	Murray Valley encephalitis
12 February 2023	Leeton	Murray Valley encephalitis
12 February 2023	Leeton	Kunjin
13 February 2023	Macquarie Marshes	Murray Valley encephalitis
13 February 2023	Macquarie Marshes	Kunjin
14 February 2023	Forbes	Murray Valley encephalitis
19 February 2023	Leeton	Murray Valley encephalitis
19 February 2023	Leeton	Kunjin
21 February 2023	Hay	Murray Valley encephalitis
23 February 2023	West Wyalong	Murray Valley encephalitis
3 March 2023	Deniliquin	Murray Valley encephalitis
5 March 2023	Macquarie Marshes	Kunjin
7 March 2023	Griffith	Murray Valley encephalitis
12 March 2023	Deniliquin	Kunjin
12 March 2023	Menindee	Kunjin
13 March 2023	Leeton	Kunjin
13 March 2023	Moree	Murray Valley encephalitis
13 March 2023	Moree	Kunjin
20 March 2023	Hay	Murray Valley encephalitis
20 March 2023	Hay	Kunjin
26 March 2023	Leeton	Kunjin
2 April 2023	Hay	Kunjin
2 April 2023	Macquarie Marshes	Kunjin
3 April 2023	Griffith	Kunjin
4 April 2023	Forbes	Murray Valley encephalitis
5 April 2023	West Wyalong	Kunjin

^{*}Chickens in Macquarie Marshes had previously seroconverted to Murray Valley encephalitis virus and continue to test positive for antibodies to this virus.

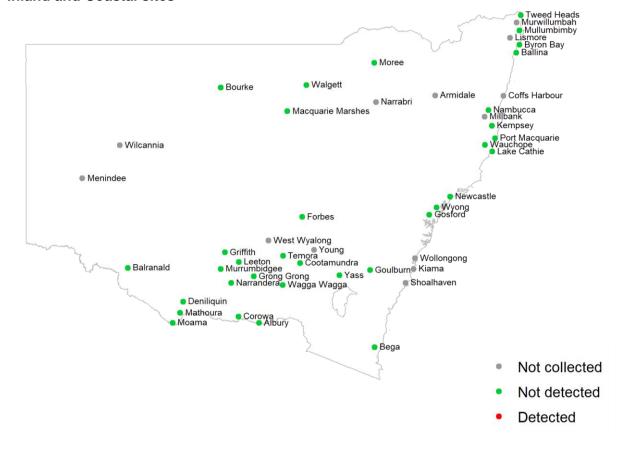
Mosquito isolates

Whole grinds of collected mosquitoes are tested for arbovirus nucleic acids to determine the presence of arboviruses in mosquitoes. Test results for detections of Ross River virus, Barmah Forest virus, Murray Valley encephalitis virus, Kunjin virus and Japanese encephalitis virus for the past week are shown in the maps below. Detections of all arboviruses (including Edge Hill virus and Stratford virus) for the season are detailed in the table.

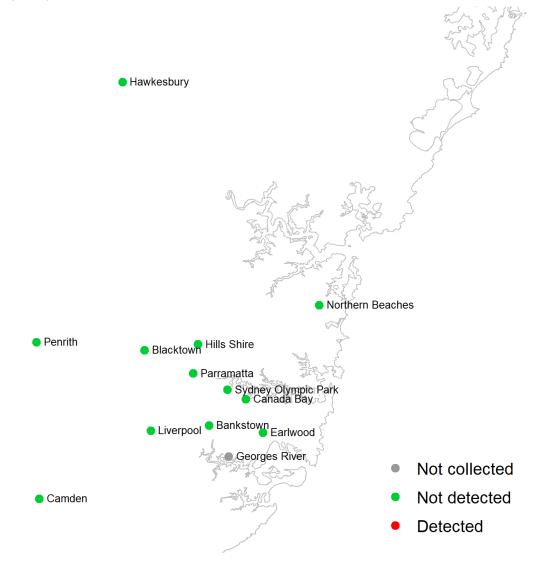
Test results for mosquito trapping sites reported in the week ending 22 April 2023

There were no detections of Ross River, Barmah Forest, Murray valley encephalitis, Kunjin or Japanese encephalitis viruses detected in mosquitoes in the week ending 22 April 2023.

Inland and Coastal sites



Sydney sites



Arboviruses detected in the 2022-2023 surveillance season

Date of sample collection	Location	Virus
14 November 2022	Macquarie Marshes	Barmah Forest
15 November 2022	Griffith	Ross River
22 November 2022	Griffith	Barmah Forest
5 December 2022	Leeton	Barmah Forest
5 December 2022	Temora	Ross River
5 December 2022	Grong Grong	Edge Hill
6 December 2022	Deniliquin	Barmah Forest
6 December 2022	Griffith	Barmah Forest
12 December 2022	Grong Grong	Barmah Forest
13 December 2022	Penrith	Edge Hill
4 January 2023	Menindee	Murray Valley encephalitis
9 January 2023	Corowa	Ross River
9 January 2023	Corowa	Edge Hill
9 January 2023	Young	Barmah Forest
10 January 2023	Griffith	Murray Valley encephalitis
10 January 2023	Menindee	Murray Valley encephalitis
16 January 2023	Griffith	Murray Valley encephalitis
17 January 2023	Mathoura	Murray Valley encephalitis
17 January 2023	Moama	Murray Valley encephalitis
23 January 2023	Macquarie Marshes	Murray Valley encephalitis
23 January 2023	Macquarie Marshes	Kunjin
23 January 2023	Temora	Murray Valley encephalitis
23 January 2023	Griffith	Kunjin
23 January 2023	Balranald	Murray Valley encephalitis
30 January 2023	Albury	Murray Valley encephalitis
30 January 2023	Mathoura	Murray Valley encephalitis
31 January 2023	Leeton	Murray Valley encephalitis
6 February 2023	Griffith	Murray Valley encephalitis
13 February 2023	Macquarie Marshes	Murray Valley encephalitis
13 February 2023	Corowa	Murray Valley encephalitis
19 February 2023	Moree	Edge Hill
20 February 2023	Corowa	Murray Valley encephalitis
21 February 2023	Deniliquin	Murray Valley encephalitis
6 March 2023	Kiama	Stratford
7 March 2023	Wyong	Stratford
7 March 2023	Penrith	Stratford
12 March 2023	Macquarie Marshes	Murray Valley encephalitis
13 March 2023	Narrandera	Ross River
13 March 2023	Georges River	Stratford
21 March 2023	Northern Beaches	Stratford
23 March 2023	Gosford	Barmah Forest
23 March 2023	Gosford	Stratford
3 April 2023	Port Macquarie	Stratford
3 April 2023	Newcastle	Edge Hill
11 April 2023	Newcastle	Edge Hill
Note:		

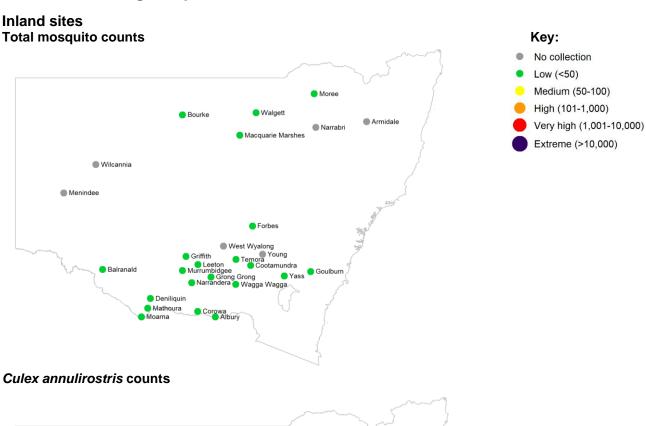
Note: Human cases of Edge Hill virus and Stratford virus have rarely been reported. Infection may present as a mild self-limiting febrile illness with body aches.

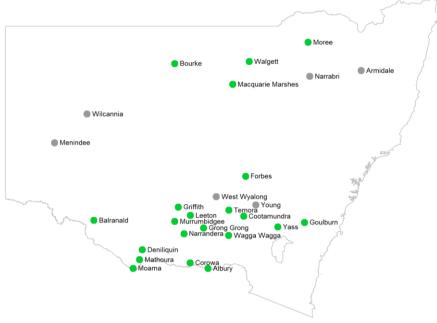
Mosquito Abundance

This section details counts of mosquitoes in the NSW Arbovirus Surveillance and Mosquito Monitoring Program. Each location represents the count average for all trapping sites at that location for the most recent week that collections were provided prior to preparation of this report.

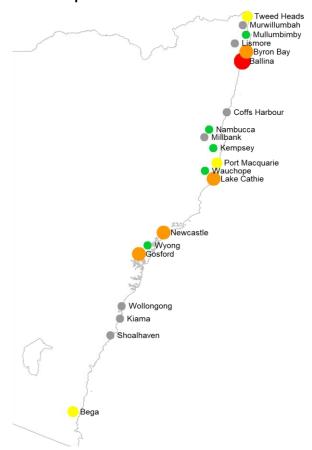
Culex annulirostris and Aedes vigilax are vectors of interest for Ross River virus and Barmah Forest virus, Culex annulirostris is also a vector for Japanese encephalitis virus.

Mosquito counts (average per trap per location) for mosquito trapping sites reported in the week ending 22 April 2023





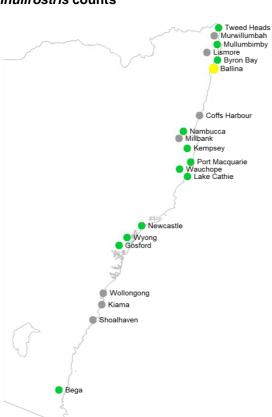
Coastal sites Total mosquito counts



Key:

- No collection Low (<50)
- Medium (50-100) High (101-1,000)
- Very high (1,001-10,000)
- Extreme (>10,000)

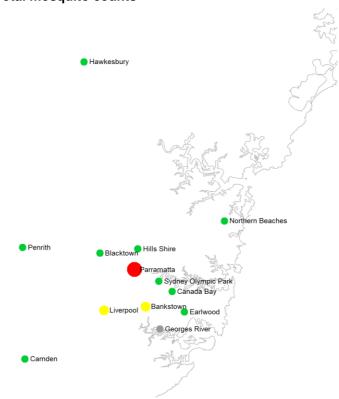
Culex annulirostris counts



Aedes vigilax counts



Sydney sites Total mosquito counts

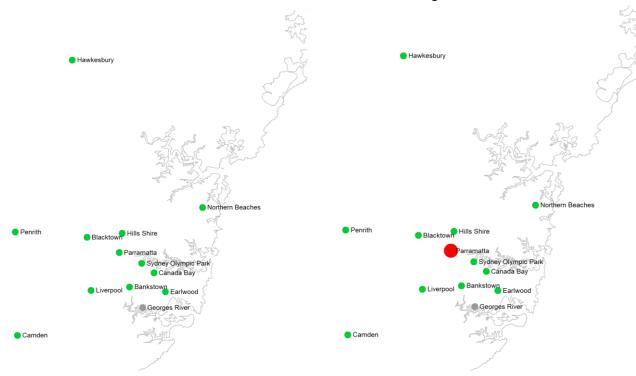


Key:

No collection
Low (<50)
Medium (50-100)
High (101-1,000)
Very high (1,001-10,000)
Extreme (>10,000)

Culex annulirostris counts

Aedes vigilax counts




Mosquito counts for the 2022-23 surveillance season Inland

"Cx. annul" refers to Culex annulirostris and "Ae. vigilax" refers to Aedes vigilax.

WEEK ENDING Feb-23 Oct-22 Nov-22 Dec-22 Jan-23 Mar-23 Apr-23 May-23 14 21 28 4 Location Mosquito 15 22 29 5 12 19 26 3 10 17 24 31 11 18 25 11 18 25 1 8 | 15 | 22 | 29 | 6 | 13 Cx. annul Albury Total Cx. annul Arm idale Total Cx. annul Balranald Total Cx. annul Bourke Total Cx. annul Cootam undra Total Cx. annul Corowa Total Cx. annul Deniliquin Total Cx. annul Forbes Total Cx. annul Goulburn Total Cx. annul Griffith Total Cx. annul Total **Grong Grong** Cx. annul Leeton Total Macquarie Cx. annul Total Marshes Cx. annul Mathoura Total Menindee Cx. annul Total Cx. annul Moama Total Cx. annul Moree Total Murrumbidgee Cx. annul Total Narrabri Cx. annul Total Cx. annul Narrandera Total Cx. annul Temora Total Cx. annul Total Wagga Wagga Cx. annul Walgett Total Cx. annul West Wyalong Total Wilcannia Cx. annul Total Cx. annul Yass Total Cx. annul Young

Key:



Coastal

Coastai													184	EEV F	=NID:A	10															
		Oct-22 Nov-22							-	Dec-2	2		W		ENDIN 1-23	IG		Fel	b-23			Ma	r-23					May	<i>t</i> -23		
Location	Mosquito	22		5	12		26	3			24	31	7	14		28	4		18	25	4	11	18	25	1	8	Apr-2:	22	29	6	13
Ballina	Cx. annul				ΙĖ																										
	Ae. vigilax																														
	Total																														
Bega	Cx. annul																														
	Ae. vigilax																														
	Total																														
Byron Bay	Cx. annul																														
	Ae. vigilax																													i	ı
	Total																													1	
Coffs Harbour	Cx. annul																													1	
	Ae. vigilax																														
	Total																														
Gosford	Cx. annul																														
	Ae. vigilax																														
	Total																														
Kempsey	Cx. annul																														
	Ae. vigilax																														
	Total																													\longrightarrow	
Kiama	Cx. annul																													\longrightarrow	
	Ae. vigilax																													$\vdash \vdash$	
	Total																													$\vdash \vdash$	
Lake Cathie	Cx. annul																													${f f eta}$	\vdash
	Ae. vigilax																													${f f eta}$	
	Total																												igsquare	${f f eta}$	
Lismore	Cx. annul																	1											ш	${f f eta}$	
	Ae. vigilax																	1											ш	${f f eta}$	
	Total																												ш	$\vdash \vdash$	
Millbank	Cx. annul																												ш	$\vdash \vdash$	
	Ae. vigilax																													\longmapsto	
	Total																	_											igwdown	${\color{red}{oldsymbol{ ilde{}}}}$	
Mullumbimby	Cx. annul Ae. vigilax																	_													
	Total																	_													
Murwillumbah	Cx. annul																		_										\vdash	\vdash	
wurwiiiumban	Ae. vigilax																												\vdash	\vdash	
	Total																												\vdash	\vdash	
Nambucca	Cx. annul																			_									\vdash	-+	
Nambucca	Ae. vigilax																	1		_							_		\vdash	-+	
	Total																			_							_				$\overline{}$
Newcastle	Cx. annul																			_							_				$\overline{}$
ivewcastie	Ae. vigilax																	_													
	Total																	_													
Port Macquarie	Cx. annul																													-	
i ort maoquaric	Ae. vigilax																													-	
	Total																													-	
Shoalhaven	Cx. annul																													-	
0	Ae. vigilax																													-	
ĺ	Total																													\Box	
Tweed Heads	Cx. annul																													$\overline{}$	
	Ae. vigilax																													i t	
	Total																												\Box	ı	
Wauchope	Cx. annul																													i t	
	Ae. vigilax																														
	Total																													ı	
Wollongong	Cx. annul				,																										
5.5	Ae. vigilax																														
	Total																														
Wyong	Cx. annul																														
´ ~	Ae. vigilax																														
L	Total																														

Sydney

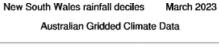
																WEE	K EN	DING														
			Oct-22			Nov	v-22				Dec-2	2			Jar	n-23			Fel	b-23			Ma	r-23				Apr-2	3		May	y-23
Location	Mosquito	15	22	29	5	12	19	26	3	10			31	7	14		28	4	11	18	25	4	11	18	25	1	8	15		29	6	13
Bankstown	Cx. annul																															
	Ae. vigilax																															
	Total																															
Blacktown	Cx. annul																															
	Ae. vigilax																															
	Total																															
Camden	Cx. annul																															
	Ae. vigilax																															
	Total																															
Canada Bay	Cx. annul																															
	Ae. vigilax																															
	Total																															
Earlwood	Cx. annul																															
	Ae. vigilax																															
	Total																															
Georges	Cx. annul																															
River	Ae. vigilax																															
	Total																															
Hawkesbury	Cx. annul																															
	Ae. vigilax																															
	Total																															
Hills Shire	Cx. annul																															
	Ae. vigilax																															
	Total																															
Liverpool	Cx. annul																															
	Ae. vigilax																															
	Total																															
Northern	Cx. annul																															
Beaches	Ae. vigilax																															
	Total																															
Parramatta	Cx. annul																															
	Ae. vigilax																															
	Total																															
Penrith	Cx. annul																															
	Ae. vigilax																															
	Total																															
Sydney	Cx. annul																															
Olympic Park	Ae. vigilax																															
1	Total																															

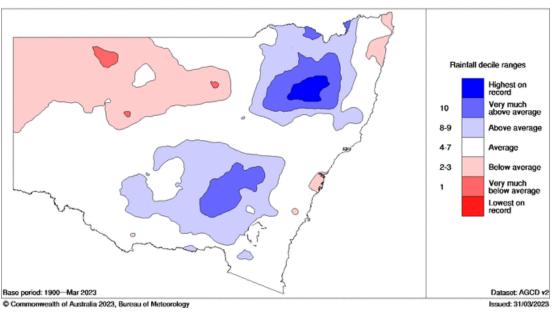
Environmental Conditions

Mosquitoes require water to breed. Rainfall and tides (for the salt marsh mosquito, *Aedes vigilax*) are important contributing factors for proliferation of mosquito numbers. Unseasonably warm weather can also contribute to higher mosquito numbers.

Rainfall

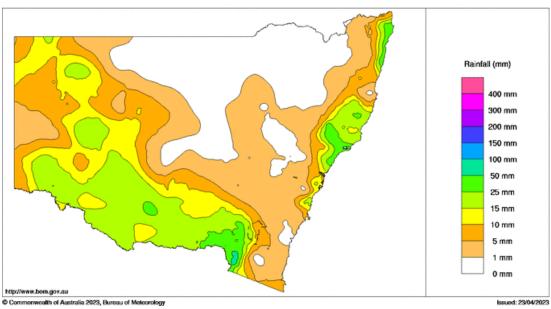
In March, rainfall was generally about average in NSW with isolated areas west of the Great Dividing Range having above average rainfall and the northwest of the state below average. In the week ending 22 April 2023, there was low rainfall across most of NSW with moderate rainfall in Sydney, along parts of mid north coast, and near the Queensland and Victorian borders.





New South Wales Rainfall Totals (mm) Week Ending 22nd April 2023

Australian Bureau of Meteorology



Source: Australian Government, Bureau of Meteorology, http://www.bom.gov.au/climate/maps/rainfall

Next month's rainfall and temperature outlook

The Bureau of Meteorology's rainfall outlook predicts that in May, there is likely to be below average rainfall across most of NSW.

www.bom.gov.au/climate/outlooks/#/rainfall/median/monthly/0

The Bureau of Meteorology's temperature outlook predicts that minimum temperatures are likely to be below average in northern inland areas and about average elsewhere in May. Maximum temperatures are likely to be above average across most of the state and about average along the coast and Victorian border.

www.bom.gov.au/climate/outlooks/#/temperature/minimum/median/monthly/0

www.bom.gov.au/climate/outlooks/#/temperature/maximum/median/monthly/0

Tides

Tidal information is relevant for the prediction of the activity of the salt marsh mosquito, *Aedes vigilax*. Typically for NSW, high tides of over 1.8 m, as measured at Sydney, can induce hatching of *Aedes vigilax* larvae. Predicted tide heights can provide some indication of when this is likely to occur.

Dates of predicted high tides of over 1.8 m at Sydney (Fort Denison)

5-9 May

Source: Australian Government, Bureau of Meteorology: www.bom.gov.au/australia/tides/#l/nsw-sydney-fort-denison
Note: Measured tides at Sydney Port Jackson for the current week are available from the NSW Government, Manly Hydraulics Laboratory: https://mhl.nsw.gov.au/Data-OceanTide.

Human Arboviral Disease Notifications

Under the *NSW Public Health Act 2010*, human arboviral infections are notifiable in NSW. The NSW Health Communicable Diseases Weekly Report (CDWR) reports confirmed and probable case numbers by the week they are received by the NSW notifiable diseases surveillance system, and is available at: www.health.nsw.gov.au/Infectious/reports/Pages/CDWR.aspx.

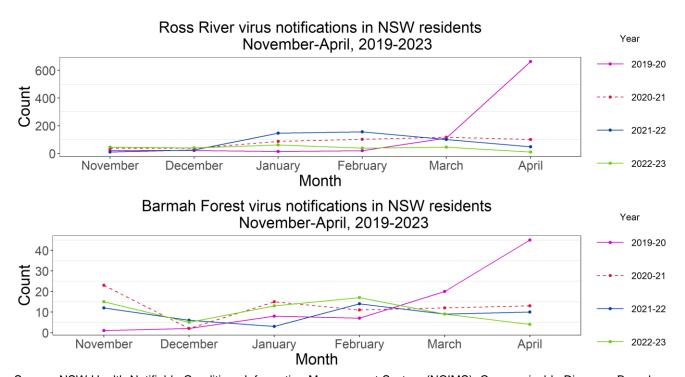
The data for Ross River virus and Barmah Forest virus from the CDWR for the latest reported 3 weeks are below.

Recent notifications of Ross River virus and Barmah Forest virus infections in humans (by date of case report received)

		Week											
	Latest week (2 Apr – 8 Apr 2023)	F 1											
Ross River virus	7	8	9										
Barmah Forest virus	1	2	2										

Source: CDWR, Communicable Diseases Branch, Health Protection NSW, NSW Health

Notifications of Ross River virus and Barmah Forest virus infections, <u>by month of disease onset</u> (the earlier of patient-reported onset or specimen collection date), are available online at: www1.health.nsw.gov.au/IDD/pages/data.aspx. The following figures show this data for November to April of the current NSW Arbovirus Surveillance and Mosquito Monitoring season (2022-2023), and the same period in the previous three years.



Source: NSW Health Notifiable Conditions Information Management System (NCIMS), Communicable Diseases Branch and Centre for Epidemiology and Evidence, NSW Health

Notes: The data for the previous month are the notifications to date (data extracted on 24 April 2023). Notifications are for NSW residents, regardless of whether the infection was acquired or diagnosed in NSW. Notifications of Ross River virus and Barmah Forest virus infection lag the date of acquiring the infection due to the time taken for symptom development, diagnosis, notification, and other factors. The weekly numbers by date of notification are useful for monitoring recent short-term trends but represent infections that were acquired some time ago. The monthly numbers by date of onset are more timely but less exact because they represent the earlier of patient-reported onset or specimen collection date and are therefore useful for monitoring general trends in human arboviral disease over the course of a season.