### **NSW Arbovirus Surveillance & Mosquito Monitoring 2020-2021**

Weekly Update: Week ending 26 December 2020 (Report Number 8)











### **Summary**

### **Arbovirus Detections**

Sentinel Chickens: There were no arbovirus detections in sentinel chickens.

Mosquito Isolates: There were no arbovirus detections in mosquito isolates.

### **Mosquito Abundance**

Inland: HIGH at Forbes. LOW at Bourke, Leeton and Albury.

Coast: HIGH at Gosford. MEDIUM at Kempsey. LOW at Byron, Ballina, Port Macquarie and Wyong.

• **Sydney:** MEDIUM at Bankstown and Sydney Olympic Park. LOW at Hills Shire, Blacktown, Parramatta, Canada Bay, Liverpool and Georges River.

### **Environmental Conditions**

- Climate: In the past week, there was low to moderate rainfall throughout most of NSW. There was less rainfall recorded near Broken Hill, inland along the Victorian border and in some areas along the north coast. Higher rainfall than usual and below usual to usual temperatures are predicted for large parts of NSW for the remainder of December and into January. Temperatures are expected to be higher along the coastal fringe of NSW and in Far West NSW.
- **Tides:** High tides over 1.8 metres are predicted to occur from 30 December-3 January and 11-16 January and 28-31 January, which could trigger hatching of *Aedes vigilax*.

### **Human Arboviral Disease Notifications**

Ross River Virus: 3 cases were notified in the week ending 12 December 2020.

Barmah Forest Virus: 2 cases were notified in the week ending 12 December 2020.

### **Comments**

Human notification data for the week ending 19 December 2020 are unavailable.

### Weekly reports are available at:

www.health.nsw.gov.au/environment/pests/vector/Pages/surveillance.aspx

### Please send questions or comments about this report to:

Surveillance and Risk Unit, Environmental Health Branch, Health Protection NSW: hssg-ehbsurveillance@health.nsw.gov.au

Testing and scientific services were provided by the Department of Medical Entomology, NSW Health Pathology (ICPMR) for mosquito surveillance, and the Arbovirus Emerging Diseases Unit, NSW Health Pathology (ICPMR) for sentinel chicken surveillance.

The arbovirus surveillance and mosquito monitoring results in this report remain the property of the NSW Ministry of Health and may not be used or disseminated to unauthorised persons or organisations without permission.

SHPN (HP NSW) 200547

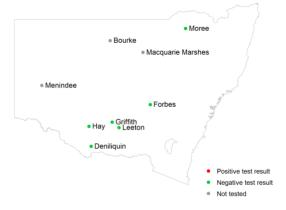
### **Arbovirus Detections**

This section details detections of Murray Valley encephalitis virus, Kunjin virus, Ross River virus and Barmah Forest virus in the NSW Arbovirus Surveillance and Mosquito Monitoring Program.

### Sentinel chickens

Chickens are bled for detection of antibodies directed against Murray Valley encephalitis virus and Kunjin virus, indicating exposure to these viruses. A test result is shown if it has been reported in the last two weeks.

### Test results for sentinel chickens in the week ending 26 December 2020



### Positive test results in the 2020-2021 surveillance season

Date of sample collection	Location	Positive test results								
There have been no detections in sentinel chickens in the 2020-2021 surveillance season										

### Mosquito isolates

Whole grinds of mosquitoes are tested for arbovirus nucleic acids (including Ross River virus and Barmah Forest virus). There were no detections of Ross River virus and Barmah Forest virus among sites that collected mosquitos in this reporting week.

### Test results for mosquito trapping sites in the week ending 26 December 2020



### Ross River and Barmah Forest viruses detected in the past three weeks

		•									
Date of sample collection	Location	Virus									
There have been no detections in mosquitoes in the 2020-2021 surveillance season											

### **Mosquito Abundance**

This section details counts of mosquitoes in the NSW Arbovirus Surveillance and Mosquito Monitoring Program. Each location represents the count average for all trapping sites at that location for specimens collected in the current reporting week.

Culex annulirostris and Aedes vigilax are vectors of interest for Ross River virus and Barmah Forest virus.

### Mosquito counts in the week ending 26 December 2020

### Key:

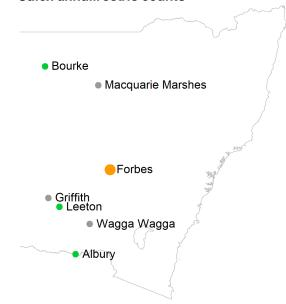
- No collection
- Low (<50)</li>
- Medium (50-100)
- High (101-1,000)
- Very high (1,001-10,000)
- Extreme (>10,000)

### **Inland sites**

### **Total mosquito counts**

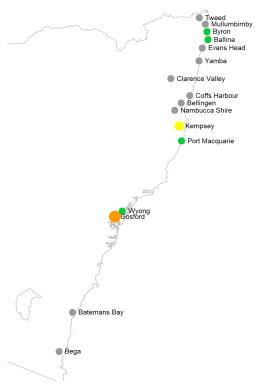
# Bourke Macquarie Marshes Forbes Griffith Leeton Wagga Wagga Albury

### Culex annulirostris counts



### **Coastal sites**

### **Total mosquito counts**

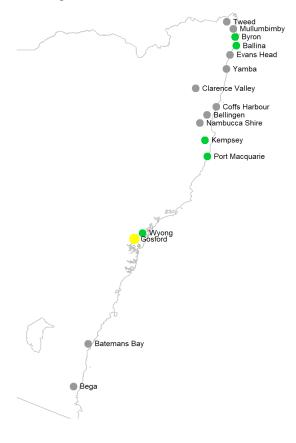


## Key: No collection Low (<50)</li> Medium (50-100) High (101-1,000) Very high (1,001-10,000) Extreme (>10,000)

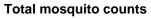
### Culex annulirostris counts

# Tweed Mullumbimby Byron Ballina Evans Head Yamba Clarence Valley Coffs Harbour Bellingen Nambucca Shire Kempsey Port Macquarie Batemans Bay

### Aedes vigilax counts



### Sydney sites





## Key: No collection Low (<50) Medium (50-100) High (101-1,000) Very high (1,001-10,000) Extreme (>10,000)

### Culex annulirostris counts

### Aedes vigilax counts



### Mosquito abundance data for 2020-21 season to date

### Key:



Data in the below tables represent the average for all trapping sites at that location. "Cx. annul" refers to Culex annulirostris and "Ae.vigilax" refers to Aedes vigilax.

### Inland

			WEEK ENDING																			
			No	v-20			Dec-20				Jan-21				Feb-21				Mar-21			
Location	Mosquito	7	14	21	28	5	12	19	26	2	9	16	23	30	6	13	20	27	6	13	20	27
Albury	Cx. annul																					
	Total																					
Bourke	Cx. annul																					
	Total																					
Forbes	Cx. annul																					
	Total																					
Griffith	Cx. annul																					
	Total																					
Leeton	Cx. annul																					
	Total																					
Macquarie Marshes	Cx. annul																					
	Total																					
Wagga Wagga	Cx. annul																					
	Total																					

### Coastal

		WEEK ENDING																				
		Nov-20 Dec-20 Jan-21 Feb-21																				
Location	Mosquito	7	14	21	28	5	12	19	26	2	9	16	23	30	6	13	20	27	6	13	20	27
Ballina	Cx. annul																					
	Ae. vigilax																					
	Total																					
Batemans Bay	Cx. annul																					
	Ae. vigilax																					
	Total																					
Bega	Cx. annul																					
	Ae. vigilax																					
	Total																					
Bellingen	Cx. annul																					
	Ae. vigilax																					
	Total																					
Byron	Cx. annul																					
	Ae. vigilax																					
	Total																					
Clarence Valley	Cx. annul																					
	Ae. vigilax																					
	Total																					
Coffs Harbour	Cx. annul																					
	Ae. vigilax																					
	Total																					
Evans Head	Cx. annul																					
	Ae. vigilax																					
	Total																					
Gosford	Cx. annul																					
	Ae. vigilax																					
	Total																					
Kempsey	Cx. annul																					
	Ae. vigilax																					
	Total																					
Mullumbimby	Cx. annul																					
	Ae. vigilax																					
	Total																					
Nambucca Shire	Cx. annul																					
	Ae. vigilax																					
	Total																					
Port Macquarie	Cx. annul																					
	Ae. vigilax																					
	Total																					
Tweed	Cx. annul										<b>†</b>											
	Ae. vigilax										<b>†</b>											
	Total										<u> </u>											
Wyong	Cx. annul										1											
,g	Ae. vigilax										1											
	Total			1							1	1		1		1	<b> </b>			1	<b>—</b>	
Yamba	Cx. annul										1					<u> </u>				1		
	Ae. vigilax			1			1			<del>                                     </del>	+				-	-	<del>                                     </del>			+	-	$\vdash$
	Total					+	<del>                                     </del>			<del>                                     </del>	+	+	1	<del>                                     </del>	<del>                                     </del>	<del>                                     </del>	<del>                                     </del>			+	<del>                                     </del>	
	liotai		l	L		1	<u> </u>	ļ	1		1			<u> </u>		1		ļ		1	1	

### Sydney

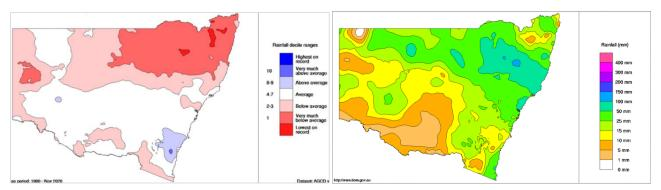
		WEEK ENDING																				
			No	v-20		1	Do	c-20		1	Jan-21					Fal	p-21		Mar-21			
Location	Mosquito	7	14	21	28	5	12	19	26	2				6	13	20	27	6 13 20			27	
Bankstown	Cx. annul	,	14	21	20	3	12	13	20		9	10	23	30	0	13	20	ZI	U	13	20	21
Dankstown	Ae. vigilax																					
	Total																					<del></del>
Blacktown	Cx. annul										<u> </u>											<del></del>
Biacktowii						-																<del></del>
	Ae. vigilax																					
Canada Bay	Total																					├
Callada Bay	Cx. annul																					<del></del>
	Ae. vigilax																					-
O	Total																					
Georges River	Cx. annul																					<u> </u>
	Ae. vigilax																					<b>—</b>
	Total																					
Hawkesbury	Cx. annul																					
	Ae. vigilax																					
	Total																					
Hills Shire	Cx. annul																					
	Ae. vigilax																					
	Total																					
Liverpool City	Cx. annul																					
	Ae. vigilax																					
	Total																					
Northern Beaches	Cx. annul																					
	Ae. vigilax																					
	Total																					
Parramatta	Cx. annul																					
	Ae. vigilax																					
	Total																					
Penrith	Cx. annul																					
	Ae. vigilax																					
	Total																					
Sydney Olympic Park																						
	Ae. vigilax																					
	Total																					
	. Juli			1	I					l	1	1	1	l	1	l	l	1			l	1

### **Environmental Conditions**

Mosquitoes require water to breed. Rainfall and tides (for the salt marsh mosquito) are important contributing factors for proliferation of mosquito numbers. Unseasonably warm weather can also contribute to higher mosquito numbers.

### Rainfall

In November, rainfall was average or below average across most of NSW. Rainfall was very much below average in the northeast part of NSW and in the west near Broken Hill. Parts of the South Coast (near the ACT) experienced above average rainfall (left). In the week ending 26 December 2020, there was low to moderate rainfall throughout most of NSW. There was less rainfall recorded near Broken Hill, inland along the Victorian border and in some areas along the north coast (right).



Source: Australian Government, Bureau of Meteorology: http://www.bom.gov.au/climate/maps/rainfall

### Next month's rainfall and temperature outlook

The Bureau of Meteorology's rainfall outlook map predicts more rainfall than usual for the remainder of December and into January in the eastern half of NSW, particularly along the coastal areas. www.bom.gov.au/climate/outlooks/#/rainfall/median/monthly/0

The Bureau of Meteorology's temperature outlook maps predict that maximum temperatures are likely to be below usual to usual across most of NSW, but higher along the coastal fringe of NSW and in Far West NSW near Broken Hill in January. Minimum temperatures are predicted to be higher than usual along the coast and in parts Southern NSW surrounding the ACT, and around usual in other areas of NSW in January. <a href="https://www.bom.gov.au/climate/outlooks/#/temperature/maximum/median/monthly/0">https://www.bom.gov.au/climate/outlooks/#/temperature/minimum/median/monthly/0</a>
<a href="https://www.bom.gov.au/climate/outlooks/#/temperature/minimum/median/monthly/0">https://www.bom.gov.au/climate/outlooks/#/temperature/minimum/median/monthly/0</a>

### **Tides**

Tidal information is relevant for the prediction of the activity of the salt marsh mosquito, *Aedes vigilax*. Typically for NSW, high tides of over 1.8 m, as measured at Sydney, can induce hatching of *Aedes vigilax* larvae. Predicted tide heights can provide some indication of when this is likely to occur.

### Dates of predicted high tides of over 1.8 m at Sydney (Fort Denison) for the next month

- 30 December 2020 3 January 2021
- 11-16 January 2021
- 28-31 January 2021

Source: Australian Government, Bureau of Meteorology: <a href="http://www.bom.gov.au/australia/tides/#!/nsw-sydney-fort-denison">http://www.bom.gov.au/australia/tides/#!/nsw-sydney-fort-denison</a>
Note: Measured tides at Sydney Port Jackson for the current week are available from the NSW Government, Manly Hydraulics Laboratory: <a href="https://mhl.nsw.gov.au/Data-OceanTide">https://mhl.nsw.gov.au/Data-OceanTide</a>.

### **Human Arboviral Disease Notifications**

Under the *NSW Public Health Act 2010*, all arboviral infections are notifiable in NSW. The NSW Health Communicable Diseases Weekly Report (CDWR)

(<u>www.health.nsw.gov.au/Infectious/reports/Pages/CDWR.aspx</u>) details cases <u>by the week that they are</u> received by NSW Public Health Units.

The data for Ross River virus and Barmah Forest virus from the CDWR for the latest reported 3 weeks are in the following table.

### Recent notifications of Ross River virus and Barmah Forest virus in humans

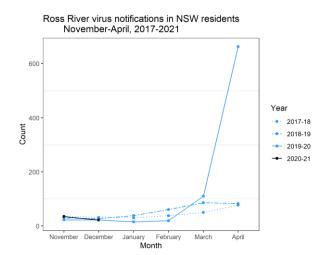
(by date of case report received)

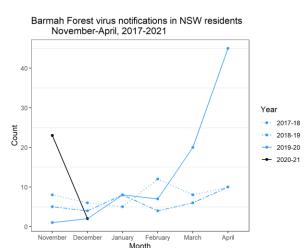
	Week										
	Latest week (6-12 Dec 2020)										
Ross River virus	3	10	12								
Barmah Forest virus	2	0	6								

Source: CDWR, Communicable Diseases Branch, Health Protection NSW, NSW Health Notifications are for NSW residents - infection may have been acquired outside NSW.

Monthly Ross River virus and Barmah Forest virus notifications, <u>by month of disease onset</u> (the earlier of patient-reported onset, specimen, or notification date), are available at the following NSW Health website: <a href="https://www1.health.nsw.gov.au/IDD/pages/data.aspx">https://www1.health.nsw.gov.au/IDD/pages/data.aspx</a>

The following figures show the monthly number of notifications of Ross River virus and Barmah Forest virus for the current NSW Arbovirus and Mosquito Monitoring season (November 2020 to April 2021), and the same period in the previous three years.





Source: NSW Health Notifiable Conditions Information Management System (NCIMS), Communicable Diseases Branch and Centre for Epidemiology and Evidence, NSW Health

Note: The data for the current month are the notifications to date (data extracted on 29 December 2020).