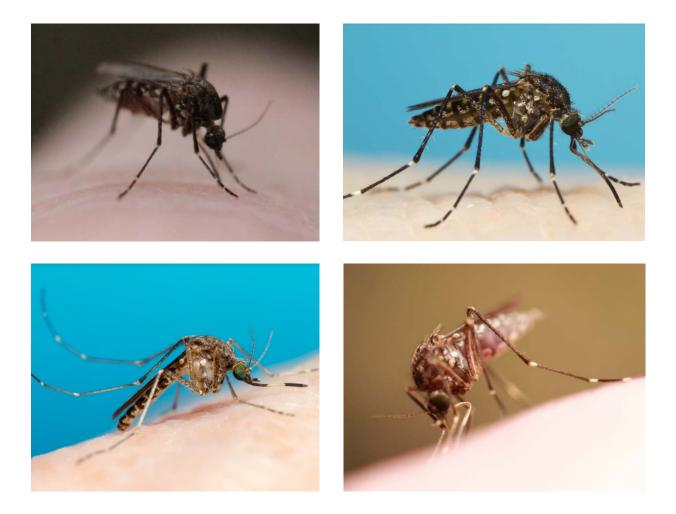
# NSW Arbovirus Surveillance & Mosquito Monitoring 2020-2021

Weekly Update: Week ending 16 January 2021

(Report Number 10)





# **Summary**

## **Arbovirus Detections**

- Sentinel Chickens: There were no arbovirus detections in sentinel chickens.
- Mosquito Isolates: There were no arbovirus detections in mosquito isolates.

## **Mosquito Abundance**

- Inland: HIGH at Macquarie Marshes and Albury. LOW at Bourke, Forbes and Wagga Wagga.
- **Coast:** VERY HIGH at Kempsey. HIGH at Tweed, Ballina and Gosford. MEDIUM at Port Macquarie. LOW at Byron and Wyong.
- **Sydney:** HIGH at Penrith, Parramatta, Bankstown and Liverpool. MEDIUM at Hills Shire, Blacktown, Canada Bay and Sydney Olympic Park. LOW at Georges River and Northern Beaches.

## **Environmental Conditions**

- **Climate:** In the past week, there was less rainfall than usual throughout most of NSW, with the exception of the north coast where there was low to moderate rainfall. About usual rainfall is predicted across most of NSW for the remainder of January, with less rainfall than usual along the north coast, along the Queensland border and inland near Dubbo. More rainfall than usual is predicted for most of NSW in February. Temperatures are likely to be above usual for most of NSW for the remainder of January and into early February.
- **Tides:** High tides over 1.8 metres are predicted to occur between 28 January-1 February, 9-13 February and 26-28 February which could trigger hatching of *Aedes vigilax*.

## **Human Arboviral Disease Notifications**

- Ross River Virus: 7 cases were notified in the week ending 26 December 2020.
- Barmah Forest Virus: 0 cases were notified in the week ending 26 December 2020.

## Comments and other findings of note

Ross River virus was detected inland in Hanwood, Griffith on 19 January 2021. This will be included in next week's surveillance report.

#### Weekly reports are available at:

www.health.nsw.gov.au/environment/pests/vector/Pages/surveillance.aspx

#### Please send questions or comments about this report to: Surveillance and Risk Unit, Environmental Health Branch, Health Protection NSW: hssg-ehbsurveillance@health.nsw.gov.au

Testing and scientific services were provided by the Department of Medical Entomology, NSW Health Pathology (ICPMR) for mosquito surveillance, and the Arbovirus Emerging Diseases Unit, NSW Health Pathology (ICPMR) for sentinel chicken surveillance.

The arbovirus surveillance and mosquito monitoring results in this report remain the property of the NSW Ministry of Health and may not be used or disseminated to unauthorised persons or organisations without permission.

SHPN (HP NSW) 200547

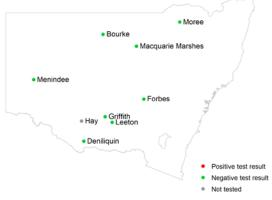
# **Arbovirus Detections**

This section details detections of Murray Valley encephalitis virus, Kunjin virus, Ross River virus and Barmah Forest virus in the NSW Arbovirus Surveillance and Mosquito Monitoring Program.

## **Sentinel chickens**

Chickens are bled for detection of antibodies directed against Murray Valley encephalitis virus and Kunjin virus, indicating exposure to these viruses. A test result is shown if it has been reported in the last two weeks.

#### Test results for sentinel chickens in the week ending 16 January 2021



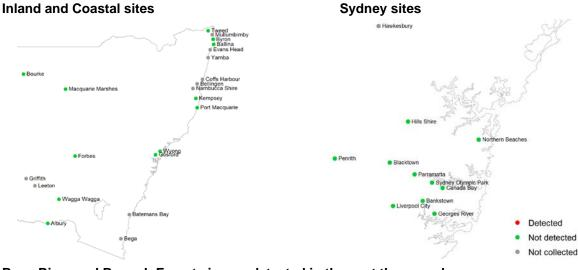
#### Positive test results in the 2020-2021 surveillance season

Date of sample collection	Location	Positive test results							
There have been no detections in sentinel chickens in the 2020-2021 surveillance season									

## **Mosquito isolates**

Whole grinds of mosquitoes are tested for arbovirus nucleic acids (including Ross River virus and Barmah Forest virus). There were no detections of Ross River virus and Barmah Forest virus among sites that collected mosquitos in this reporting week.

## Test results for mosquito trapping sites in the week ending 16 January 2021



### Ross River and Barmah Forest viruses detected in the past three weeks

#### Date of sample collection Location

There have been no Ross River or Barmah Forest virus detections in the 2020-2021 surveillance season up to 16 January 2021.

Virus

# **Mosquito Abundance**

This section details counts of mosquitoes in the NSW Arbovirus Surveillance and Mosquito Monitoring Program. Each location represents the count average for all trapping sites at that location for specimens collected in the current reporting week.

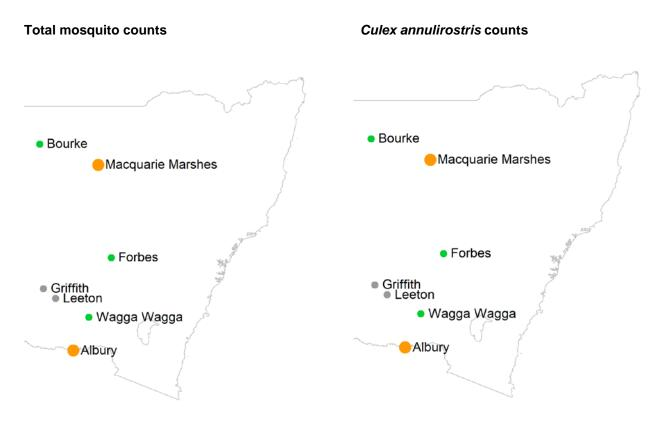
Culex annulirostris and Aedes vigilax are vectors of interest for Ross River virus and Barmah Forest virus.

## Mosquito counts in the week ending 16 January 2021

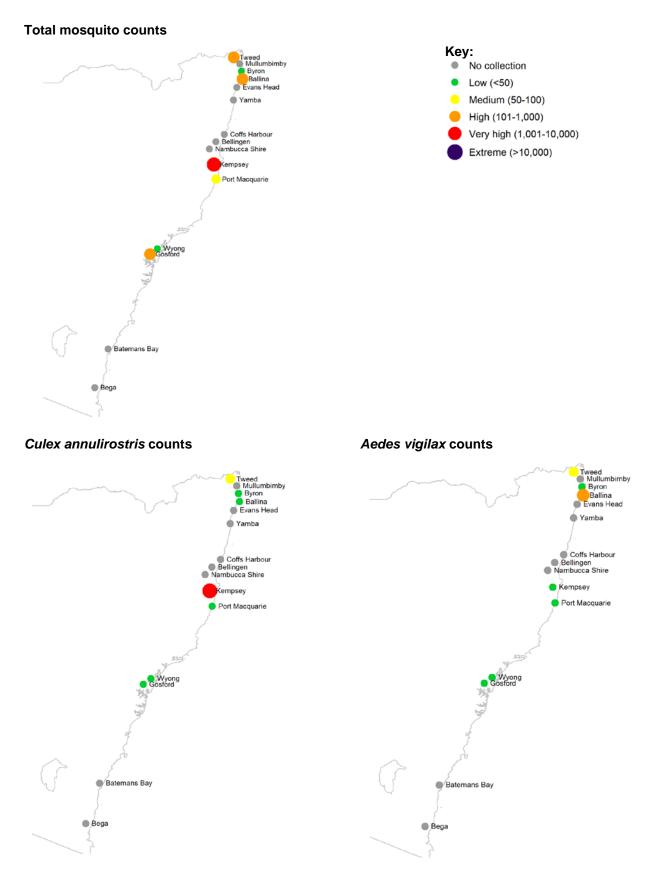


- No collection
- Low (<50)</p>
- Medium (50-100)
- High (101-1,000)
- Very high (1,001-10,000)
- Extreme (>10,000)

Inland sites



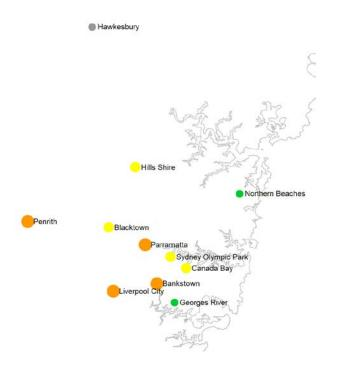
#### **Coastal sites**




# 4

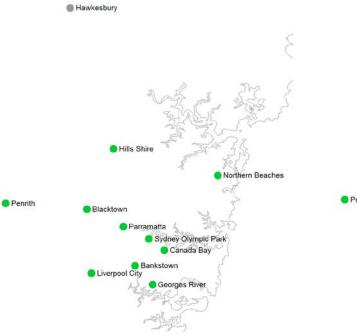
## Sydney sites

#### **Total mosquito counts**





Culex annulirostris counts



Aedes vigilax counts



## Mosquito abundance data for 2020-21 season to date

Key:



Data in the below tables represent the average for all trapping sites at that location. "*Cx. annul*" refers to *Culex annulirostris* and "*Ae.vigilax*" refers to *Aedes vigilax*.

### Inland

		WEEK ENDING																				
		No	v-20			Dec-20				Jan-21				Feb-21				Mar-21				
Location	Mosquito	7	14	21	28	5	12	19	26	2	9	16	23	30	6	13	20	27	6	13	20	27
Albury	Cx. annul																					
	Total																					
Bourke	Cx. annul																					
	Total																					
Forbes	Cx. annul																					
	Total																					
Griffith	Cx. annul																					
	Total																					
Leeton	Cx. annul																					
	Total																					
Macquarie Marshes	Cx. annul																					
	Total																					
Wagga Wagga	Cx. annul																					
	Total																					

## Coastal

											W	EEK ENDI	NG									
		No	v-20			De	c-20				Jan-21				Feb	<b>b-21</b>			Ma	r-21		
Location	Mosquito	7	14	21	28	5	12	19	26	2	9	16	23	30	6	13	20	27	6	13	20	27
Ballina	Cx. annul																					
	Ae. vigilax																					
	Total																					
Byron	Cx. annul																					
	Ae. vigilax																					
	Total																					
Coffs Harbour	Cx. annul																					
	Ae. vigilax																					
	Total																					
Gosford	Cx. annul																					
	Ae. vigilax																					
	Total																					
Kempsey	Cx. annul																					
	Ae. vigilax																					
	Total																					
Port Macquarie	Cx. annul																					
	Ae. vigilax																					
	Total																					
Tweed	Cx. annul																					
	Ae. vigilax																					
	Total																					
Wyong	Cx. annul																					
	Ae. vigilax																					
	Total																					
Yamba	Cx. annul																					
	Ae. vigilax																					
	Total																					

# Sydney

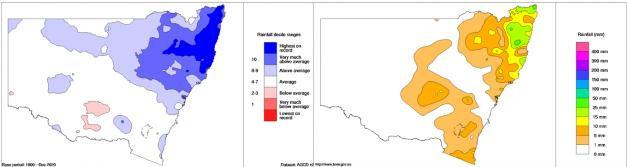
											w	EEK ENDI	NG									
		Nov-20					Dec	:-20				Jan-21				Feb	o-21		Mar-21			
Location	Mosquito	7	14	21	28	5	12	19	26	2	9	16	23	30	6	13	20	27	6	13	20	27
Bankstown	Cx. annul																					
	Ae. vigilax																					
	Total																					
Blacktown	Cx. annul																					
	Ae. vigilax																					
	Total																					
Canada Bay	Cx. annul																					
-	Ae. vigilax																					i – – – – – – – – – – – – – – – – – – –
	Total																					i – – – – – – – – – – – – – – – – – – –
Georges River	Cx. annul																					
	Ae. vigilax																					
	Total																					
Hawkesbury	Cx. annul																					
	Ae. vigilax																					
	Total																					
Hills Shire	Cx. annul																					
	Ae. vigilax																					
	Total																					
Liverpool City	Cx. annul																					[]
	Ae. vigilax																					
	Total																					
Northern Beaches	Cx. annul																					
	Ae. vigilax																					
	Total																					
Parramatta	Cx. annul																					
	Ae. vigilax																					
	Total																					[]
Penrith	Cx. annul																					
	Ae. vigilax			t	t									1				t		ł		[]
	Total																					['
Sydney Olympic Park	Cx. annul																		<u> </u>			
,,,	Ae. vigilax																		<u> </u>			
	Total																					
	i olai		1	I	I									I	I			I	1	I		·

# **Environmental Conditions**

Mosquitoes require water to breed. Rainfall and tides (for the salt marsh mosquito) are important contributing factors for proliferation of mosquito numbers. Unseasonably warm weather can also contribute to higher mosquito numbers.

## Rainfall

In December, rainfall was above average to very much above average in north-eastern NSW and most of northern NSW, with the highest rainfall on record along the north coast. Rainfall was generally average in central, western and southern NSW (left). In the week ending 16 January 2021, there was less rainfall than usual throughout most of NSW, with the exception of the north coast where there was low to moderate rainfall (right).



Source: Australian Government, Bureau of Meteorology: http://www.bom.gov.au/climate/maps/rainfall

## Next month's rainfall and temperature outlook

The Bureau of Meteorology's rainfall outlook map predicts about usual rainfall across most of NSW for the remainder of January, with less rainfall than usual along the north coast, along the Queensland border and inland near Dubbo. More rainfall than usual is predicted for most of NSW in February. www.bom.gov.au/climate/outlooks/#/rainfall/median/monthly/0

The Bureau of Meteorology's temperature outlook maps predict that maximum temperatures are likely to be above usual for most of NSW for the remainder of January and into early February. Minimum temperatures are also predicted to be higher than usual across most of NSW for the remainder of January and into early February.

www.bom.gov.au/climate/outlooks/#/temperature/maximum/median/monthly/0 www.bom.gov.au/climate/outlooks/#/temperature/minimum/median/monthly/0

## Tides

Tidal information is relevant for the prediction of the activity of the salt marsh mosquito, *Aedes vigilax*. Typically for NSW, high tides of over 1.8 m, as measured at Sydney, can induce hatching of *Aedes vigilax* larvae. Predicted tide heights can provide some indication of when this is likely to occur.

#### Dates of predicted high tides of over 1.8 m at Sydney (Fort Denison) for the next month

- 28 January 1 February 2021
- 9-13 February 2021
- 26-28 February 2021

Source: Australian Government, Bureau of Meteorology: <u>http://www.bom.gov.au/australia/tides/#!/nsw-sydney-fort-denison</u> Note: Measured tides at Sydney Port Jackson for the current week are available from the NSW Government, Manly Hydraulics Laboratory: <u>https://mhl.nsw.gov.au/Data-OceanTide</u>.

# **Human Arboviral Disease Notifications**

Under the *NSW Public Health Act 2010*, all arboviral infections are notifiable in NSW. The NSW Health Communicable Diseases Weekly Report (CDWR)

(www.health.nsw.gov.au/Infectious/reports/Pages/CDWR.aspx) details cases by the week that they are received by NSW Public Health Units.

The data for Ross River virus and Barmah Forest virus from the CDWR for the latest reported 3 weeks are in the following table.

#### Recent notifications of Ross River virus and Barmah Forest virus in humans

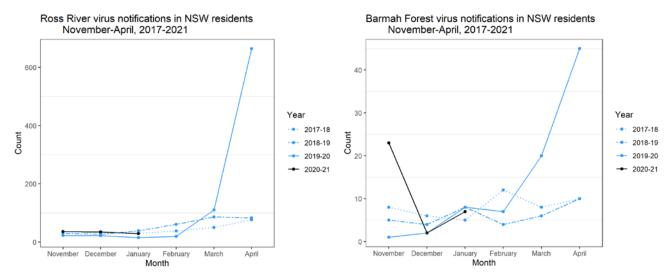
(by date of case report received)

	Week										
	Latest week (20-26 Dec 2020)	1-week prior (13-19 Dec 2020)	2-weeks prior (6 Dec-12 Dec 2020)								
Ross River virus	7	10	3								
Barmah Forest virus	0	1	2								

Source: CDWR, Communicable Diseases Branch, Health Protection NSW, NSW Health Notifications are for NSW residents - infection may have been acquired outside NSW.

Monthly Ross River virus and Barmah Forest virus notifications, <u>by month of disease onset</u> (the earlier of patient-reported onset, specimen, or notification date), are available at the following NSW Health website: https://www1.health.nsw.gov.au/IDD/pages/data.aspx

The following figures show the monthly number of notifications of Ross River virus and Barmah Forest virus for the current NSW Arbovirus and Mosquito Monitoring season (November 2020 to April 2021), and the same period in the previous three years.



Source: NSW Health Notifiable Conditions Information Management System (NCIMS), Communicable Diseases Branch and Centre for Epidemiology and Evidence, NSW Health

Note: The data for the current month are the notifications to date (data extracted on 21 January 2021).